National Register of Historic Places Inventory—Nomination Form

For NPS use only

received

date entered

See instructions in How to Complete National Register Forms
Type all entries—complete applicable sections

Type all entries—complete applicable se	ections		
1. Name			
historic Ramsay Historic Distric	t 245B28B		
Ramsay Townsite			
2. Location			
street & number 6½ miles west of B	utte, MT on inters	tate 90 N	∕A not for publication
city, town Butte, Montana	X vicinity of	congressional distri	ct # 1 Western
state Montana code	030 county	Silver Bow	code 093
3. Classification			
Category X district — public — building(s) — structure — site — object — in process — being considered N/A	Status X occupied unoccupied work in progress Accessible yes: restricted yes: unrestricted no	Present Use agriculture _X commercial _X educational entertainment government industrial military	museum X park X private residence religious scientific transportation other:
4. Owner of Proper			
street & number			
city, town	vicinity of	state	
5. Location of Lega	al Descripti	on	
		and Recorder's Offi	ce
Counthouse 15		<u> </u>	3.2
Rutto	3 W. Grantee		Montana
city, town	in Evicting	State	noncana
6. Representation	in Existing	Surveys	
title Ramsay Historic Inventory	has this pr	operty been determined el	igible?yesX_n
date December, 1986		federal state	te county X loca
depository for survey records State H	istoric Preservat	ion Office	
city, town Helena		state	Montana 59620

7. Description

Condition excellent _X good fair	deteriorated ruins unexposed	Check one unaltered _X_ altered	Check one	
----------------------------------	------------------------------	---------------------------------	-----------	--

Describe the present and original (if known) physical appearance

Built by the E. I. du Pont de Nemours and Company in 1916-17, Ramsay was part of a social welfare program which created first-rate housing for its employees. The physical layout of the village epitomized characteristics of the planned community and demonstrated that the DuPont Company furnished amenities better than the standard company village.

Seven miles west of Butte along Interstate 90, Ramsay lies on level ground where Brown's Gulch Creek flows into Silver Bow Creek. The original Butte-Anaconda highway now divides the village from the explosives plant to the north. Most of the plant has been torn down. However, the office, brick storage magazines, several corrugated-iron buildings and a water tower still exist among numerous foundations. Now, the interstate, with a high overpass, blocks the view between Ramsay and the remnants of the plant. Ramsay is also situated along the Butte, Anaconda and Pacific Railway. Still visible is the bed of the BAP railroad spur that left the mainline at the village and proceeded north for about one-half mile to the explosives magazines.

Surrounded by open pasture, Ramsay appears as an isolated village in a rural area. Constructed along a grid system of four streets, the town consists of thirty-four residences, twenty-eight of which exhibit only three original architectural styles. These dwellings line two wide streets, Palmer and Laird, which run north-south and intersect two east-west streets, Beulah and Russell. Large, regularly-spaced lots surround each house. Wide alleys down the center of the blocks divide the rear lots of each residence. On the south end of the village, Laird Street extends beyond the grid system. In this area, locally known as "Wilmington Row," three residences sit apart from the rest of the village. Homes for DuPont Company managers, the buildings are larger than other dwellings in the village and have a different architectural style. Across the street from the superintendent's house is a park with a warming shelter, obviously used for a skating rink in the winter. The Ramsay Consolidated School stands on the west side of the village, behind the two rows of residences. To the north of the school, is a large open park area. Four original communal garages still exist within Ramsay, three in the southeast corner and one in the northwest corner of the town.

Twenty-eight of the homes fall into three architectural catagories. The DuPont Company named each style after one of their company towns where apparently the design arose. Most of the dwellings (nineteen) are DuPont-style cottages including all of the Palmer Street residences. These are rectangular-shaped, wood-frame residences with a hip roof. Half-hip roofed dormers extend from the roof on the fronts of the buildings, making the cottages one-and-a-half story. Under roof eaves are slightly-curved eave brackets. Originally, all windows were double-hung sash. Characteristically, in the front was a wooden cut-away porch with shingled posts and a small balustrade with turned

National Register of Historic Places Continuation Sheet

2000		7		1
Section	number		Page _	1

spindles, square posts and wooden steps. Although initially DuPont-style houses had wood shingle siding, a few later owners have covered their homes with metal siding. The house at 2 Laird is the best example in Ramsay of the DuPont style. DuPont, Washington features many residences of this architectural design. As the company erected DuPont earlier than Ramsay, it probably used the same architectural plan when it built Ramsay. Of the nineteen DuPont-style cottages, mostly along Palmer Street, sixteen retain their historic integrity despite minor alterations such as the addition of metal siding.

Six Hopewell-style cottages clump together on the southwest end of Laird Street. These buildings have a distinctly east coast flavor, their design originating in the DuPont Company town of Hopewell, Virginia. They are rectangular-shaped, wood-frame dwellings with a gable roof. Protruding from the gable roof is a dormer with a shed roof. Eave brackets extend under the dormer and main roofs. Windows are six-light double-hung and are framed with decorative shutters. Originally, Hopewell-style cottages were wood-shingled but over time most have been sided with metal. Apparently, the front porches consisted of wooden steps and a shed roof with eave brackets over the main entrance supported by plain wood posts. In Ramsay, 22 Laird best represents the Hopewell style. Although the Hopewell cottages have sustained minor alterations such as siding, all six retain their historic integrity.

Only three Louviers-style cottages exist in Ramsay, all sitting together on the northeast side of Laird Street. One of the most basic designs for worker housing, these houses are square, wood-frame and have hip roofs. Windows are double-hung sash. In the front of the houses are porches which initially had shed roofs and wooden posts. Now, all of these porches have been enclosed to provide additional space. All three have recently been covered with lapped metal siding which resembles the original wood siding. The DuPont Company built Louviers, Colorado, just south of Denver, in 1908. There, the square, hipped-roofed workers' cottage predominates and presumably set a precedent for a building type in Ramsay. Two Louviers-style cottages retain their historic integrity. However, 9 Laird has lost its integrity with an addition which obscures its original shape.

Other original residences which do not fall into these three design catagories are the homes of the DuPont executives at the south end of Laird Street. Largest and most elaborate is the superintendents' house at 21 Laird. This two-and-a-half story Colonial Revival residence with a hip roof has wood shingles on the first floor and beveled lap siding on the second. The double-hung windows have six-lights, exist in pairs

National Register of Historic Places Continuation Sheet

Section	number	7	_ Page _	2	
	C. C. Section 1995 (Sec. 2017)				_

and are flanked by decorative shutters. To the south, is a one-story sun porch with twelve-light windows. A dormer with a shallow-arched roof and two 8/8 double-hung windows projects from the roof. On the west side of the building is a polygonal bay with five 4/4 double-hung windows and a porch consisting of concrete steps, a gabled overdoor and Tuscan posts. This residence retains a very high degree of historic architectural integrity.

Next door to the south of the superintendent's house is the assistant manager's residence at 23 Laird. Smaller than 21 Laird but larger than the workers' cottages, this bungalow-style dwelling is rectangular in shape with a gable roof. Under the eaves are simple eave brackets and knee braces. A dormer with a shed roof and two pairs of double-hung windows runs the full length of the west pitch of the gable roof. Also on the west side is a porch that has an extended gable roof, Tuscan posts and a wooden balustrade. Despite the recent application of lapped siding, this residence very nearly retains its original historic appearance.

Across the street from the assistant manager's house is another residence at 26 Laird that also is somewhat larger than the workers' housing. Along with the two executives' residences, this building sets at the south end of the village, slightly apart from the rows of cottages. Although the style of this house is unique in Ramsay, the exact design is found throughout the planned community of DuPont, Washington. One-and-a-half stories, the structure has a rectangular shape with a gable roof. Projecting from the east pitch of the gable is a dormer with a shed roof and two double-hung windows. The gable extends on the east side to form the roof of the front porch. Decorative knee braces support the porch roof. The wooden porch has a wooden balustrade with turned spindles. This house retains excellent historic architectural integrity.

Each house is an intrinsically significant component within a planned community of similar buildings. In order to be considered a contributing element of the historic district, a residence must retain its original lot location, setting within the village, basic architectural design and visual appearance, which permits each residence to be identified readily as one of the many houses of the same style. Due to the maintenance of uniform facades, Ramsay still conveys a strong sense of being a company town. The houses set in three rows on evenly spaced lots with identical setbacks from the street. Therefore, location, design and setting become especially important elements in establishing historic integrity in Ramsay.

Most of the buildings in Ramsay have sustained some alterations since their period of significance from 1916-1921. Within the townsite, some original double-hung windows have been modified by the removal of the original sash and replacement with single fixed-panes. Such a minor alteration is not considered to seriously detract from the integrity of a residence in cases

National Register of Historic Places Continuation Sheet

Section	number	7	Page _	3	
Occion	Hullibel		i age _		_

where the new window has filled the exact same opening as the original window and all original framing remains intact. Modern additions to the small cottages of Ramsay have the potential to obscure the original style of the building. When small additions have been constructed to the side or rear of residences, and the original shape and floor plan of the historic building was still clearly evident, the residence was judged to still make a positive contribution to the historic district, with the most important elements of the building's historic architectural integrity remaining essentially intact.

The application of modern siding materials, asbestos roofing and the replacement of wooden front porches with concrete stoops with wrought iron porch roof supports are fairly common alterations to Ramsay's historic buildings. Although these changes do compromise the historic material integrity of the district, they very often do not affect the more important elements of integrity of location, setting, feeling, association and design. An excellent example of such an altered residence is at 8 Laird. Despite the addition of lapped metal siding, new roofing and the replacement of wooden porch posts with iron posts, the structure still clearly exhibits the essential characteristics of a Dupont-style cottage, as does the residence at 2 Laird, which Ramsay's most pristine example of the DuPont-style. Another example of relatively minor alteration to a pair of historic buildings are the Louviers-style cottages at 5 and 7 Laird, which have had their front porches filled in. These two residences still make very positive contributions to the historic character of the district because they both retain their basic shapes, fenestration, setbacks, historic fabric and clear design elements of the standardized Louviers-style cottage.

Careful evaluation of the historic architectural integrity of each building within the Ramsay Historic District was undertaken by Janet Ore, historic preservation officer for the Butte-Silver Bow Consolidated Government, in consultation with the staft of the State Historic Preservation Office. When original setbacks, floor plans, fenestration patterns, entrances, building shape, and essential decorative design elements of each of the three basic standardized house plans remained clearly evident, residences altered by the construction of additions, application of siding, or minor window replacement were judged to still make a positive contribution to the historic character of this unusually well preserved company town.

National Register of Historic Places Inventory—Nomination Form

Par 1005 use only date entered of adjust when the

Continuation sheet

Item number

Page

CONTRIBUTING BUILDINGS WITHIN RAMSEY HISTORIC DISTRICT

DuPont-style residences:

2 Laird photographs #1 and #21 4 Laird

5 Laird

6 Laird

8 Laird 15 Laird

19 Laird

27 Palmer

28 Palmer

29 Palmer

30 Palmer

31 Palmer photograph #16

32 Palmer photographs #2 and #16

33 Palmer photograph #16

34 Palmer

35 Palmer

Hopewell-style residences:

10 Laird

12 Laird

14 Laird 16 Laird

18 Laird photograph #4

22 Laird photograph #3

Louviers-style residences:

5 Laird photograph #15

7 Laird photographs #5 and #15

11 Laird photograph #15

Other residences and structures:

21 Laird photographs #6, #9 and #19

23 Laird photographs #7, #9, and #20

26 Laird photograph #8

four garages on Russell Street photograph #11

garage behind Laird Street

three stone explosives magazines photograph #10

NON-CONTRIBUTING BUILDINGS WITHIN RAMSAY HISTORIC DISTRICT

Modern residences:

Altered historic buildings:

1 Laird

3 Laird house behind School 9 Laird photograph #15

13 Laird photographs #12 and #15

17 Laird photograph #13

20 Laird

Ramsay School Building photographs #14 and #22

TOTAL

31 contributing resources 8 non-contributing resources

8. Significance

Period	Areas of Significance—Cl	neck and justify below		
prehistoric 1400–1499 1500–1599 1600–1699 1700–1799 1800–1899 X 1900–	archeology-prehistoric archeology-historic agriculture architecture art commerce communications	X community planning conservation economics education engineering exploration/settlement X industry invention	landscape architecture law literature military music philosophy politics/government	e religion science sculpture social/ humanitarian theater transportation other (specify)

Specific dates 1916-1921

Builder/Architect Builders: Clifton, Applegate & Toole

Statement of Significance (in one paragraph)

The historic town of Ramsay, Montana is significant because it is an intact example of an early twentieth-century, planned, DuPont Company town. Built by the E.I. DuPont de Nemours and Company between 1916 and 1917, Ramsay was part of the company's employee housing program and just one of many such villages DuPont erected nationwide. It is the only DuPont Company town in Montana. The firm constructed the village and explosives plant during World War I to supply dynamite for the nearby copper mines at Butte.

By the early twentieth century, the DuPont Company had risen to become a leader in the explosives industry and had developed a social welfare program for its employees. Company-provided housing was a prevalent concept among many large companies at the time. Firms such as DuPont wanted to attract skilled stable workers, promote greater efficiency and exert more control over their labor force through management of employee living conditions.

Although DuPont constructed some worker housing earlier, by 1900 it had refined its program and had erected numerous villages adjacent to explosives manufacturing plants. In its pre-World War I phase, DuPont built two communities which set a precedent for later buildings in Ramsay. In DuPont, Washington, a one-and-a-half story, rectangular, hip-roofed dwelling with a cutaway front porch became standardized as the "DuPont-style cottage." This same architectural style predominates in Ramsay. At Louviers, Colorado, the DuPont Company fabricated a town with many square, hip-roofed, wood-frame residences, known throughout the United States as workers' cottages. The company named this design the "Louviers' cottage" and used it for three houses in Ramsay. Also concerned about infrastructure, landscaping and social amenities in its towns, the DuPont Company tried to provide quality living in its towns.

During World War I, the DuPont Company greatly increased its production of explosives, both to supply munitions and industries supporting the war effort. During this period, the company erected new plants and expanded its existing facilities. With shortages of workers in these isolated explosives manufacturing locations, DuPont found it necessary to build more employee housing. Hopewell, Virginia became the site of both a large munitions factory and a vast new DuPont town. In addition to other established styles, the rectangular, gable-roofed residence from Hopewell provided a template for housing in other World War I era DuPont towns, such as Ramsay.

9. Major Bibliographical References

see continuation sheet

10. Geograph			
Acreage of nominated property Quadrangle name Butte No UTM References	, approximately 25 orth, Montana	acres	Quadrangle scale 1:62500
A 1 2 3 6 9 6 5 0 Zone Easting	5 0 9 6 0 5 0	B 1 2	
c 1,2 36,92,50	5 ₁ 0 9 ₁ 5 7 ₁ 0 ₁ 0 5 ₁ 0 9 ₁ 5 6 ₁ 0 ₁ 0	D [1 ₁ 2 F [
	لسأبلب	н	
Verbal boundary description	n and justification		
see continuation sheet	SE4SW4 section	14 and NE4NW4	section 23, T3N;R9W
List all states and counties	for properties overl	apping state or	county boundaries
state	code	county	code
tate	code	county	code
organization Butte-Silver	Consolidated Ci Bow		date January 15, 1987
street & number Courthous	se, 155 West Gran	ite	telephone (406) 723-8262 Ext. 216
ity or town Butte			state Montana 59701
12. State His	toric Prese	ervation	Officer Certification
he evaluated significance of the	nis property within the s	state is:	The state of the s
national	state	X local	
	perty for inclusion in th	ne National Registe	toric Preservation Act of 1966 (Public Law 89– er and certify that it has been evaluated ervice.
State Historic Preservation Offi	cer signature	marelle	Sleefy
itle	42	490	0 date 11-24-87
For NPS use only			
I hereby certify that this p	roperty is included in th	ne National Registe	
Keeper of the National Reg	ister		date
1847 - 48			dete
Attest: Chief of Registration			date

National Register of Historic Places Continuation Sheet

Section	number	8	Page _	1	

The tremendous boom in copper mining in Butte, Montana during World War I prompted the DuPont Company to erect an explosives plant near the Mining City. Reviewing various potential locations, DuPont selected the Ramsay site for its geographic advantages, its proximity to three railroad lines and the mines at Butte, and because DuPont and its subsidiaries already owned some property at the site. Construction of Ramsay facilities began in the spring of 1916 and continued into 1917. The result was a small factory with a capacity of 750,000 pounds of dynamite a month situated north of the Anaconda highway. Next to the railroad lines a half a mile south of the plant was the village of Ramsay with thirty-one new residences, a boarding house and school.

Ramsay contained characteristics of the standard early twentieth—century company town as well as typifying the DuPont style of village. Because most dwellings DuPont erected fell within only three architectural designs and stood on a grid system of wide streets, Ramsay's general appearance was one of uniformity. The DuPont Company owned all the residences and rented them only to its employees. As in many company towns, these houses were detached wood-frame cottages. Standard architectural styles from earlier DuPont towns linked Ramsay with other similar communities across the nation. DuPont provided its villages with a good infrastructure and utility system. A water system, sanitary sewers, electric lights and streetlights serviced Ramsay. Sidewalks lined the wide streets. Concerned about cultural and aesthetic amenities, DuPont proved landscaping, parks and recreational facilities within the village.

After World War I, the nation sank into a business depression. By 1920, the economic situation had seriously affected both copper mining and the explosives industry. The DuPont Company found that it was cheaper to ship in explosives to the Butte copper mines from its other plants than to keep its Montana facilities in production. As a consequence, in 1921 the company shut down the Ramsay plant, laid-off its laborers and transferred men in managerial positions to other DuPont factories.

Except for several men left to care for the village and magazines, former DuPont employees vacated the village. Throughout the 1920s, only three or four families lived in Ramsay. During the Great Depression of the 1930s, DuPont opened up the houses for non-company tenants. Most of these families found Ramsay rents less expensive than in Butte and commuted by automobile to the Mining City. In the early 1940s, DuPont decided to divest itself of Ramsay. Rather than dispense of the property individually, in 1942 the company sold the entire village to a former employee, George Russell. Throughout the 1940s and early 1950s, Russell improved the houses and re-sold them to


National Register of Historic Places Continuation Sheet

_	A. S. S.	8	E-MOTO	2
Section	number		Page _	-

individuals. Today, Ramsay is little changed from its original appearance despite metal siding on many of the houses.

Ramsay's significance stems from its purpose, location and its uniformity. The characteristics of a DuPont Company town link it with other communities throughout the nation. Construction of DuPont's Ramsay facilities in 1916 was directly related to World War I and the tremendous industrial growth it inspired. Copper mining in Butte during the war required enormous quantities of explosives which encouraged DuPont to erect a plant nearby. When industry and especially copper mining slumped after World War I, DuPont decided to close its Montana plant. Most DuPont employees left Ramsay in 1921, thus ending Ramsay's significance as a DuPont Company town.

National Register of Historic Places Inventory—Nomination Form



Continuation sheet

Sources Consulted

Item number 9

Page 1

"Anaconda." Fortune. December 1936.

Butte Miner. 23 July 1916.

Butte Polk City Directories, 1885-6, 1889, 1900-1915.

Deeds located in Butte-Silver Bow Clerk & Recorder's Office, Courthouse, Butte, Mt. 85-277, 27-234, 67-317, 85-275, 143-52, 126-173, 125-431, 93-108, 67-317, 188-225.

DuPont Company Papers. Hagley Museum & Library, Wilmington, De. includes:
Brown, J. Thompson. "Welfare Work of the High Explosives Operating Department," and,
"Living Conditions of Our Workmen." In Minutes of the High Explosives Operating
Department Superintendent's Meeting, 11 May 1916, 23 April 1912; Report to H.M. Barksdale
from Harry F. Pierce, Chief Engineer, 26 May 1914, W.C. Howard, Manager to Charles
Patterson, Vice-President, 22 April 1913; "Montana Dynamite Plant," Memo for Report
to Executive Committee, 19 Decmeber 1913; "Advice of Action," 30 January 1914; unsigned letter to Coleman duPont, President, 2 June 1914; Work Order Cards; Departmental Meeting Minutes.

Engineering & Mining Journal. 14 October 1916, 13 October 1917, 18 November 1920.

"History of Explosives." Author unknown. Title unknown. Xerox copy in writer's possession.

Interview with William Cullen, October 10, 1986.

Interview with Pat Mullins, October 9, 1986.

Interview with William Mullins, October 1, 1986.

Linn, Jr., Mott. "The E.I. DuPont De Nemours and Company's Housing for its Workers." Honors Thesis: University of Delaware, 1983.

Location Map--Ramsay Works. 19 September 1916. Located in Butte-Silver Bow Surveyor's Office, Courthouse, Butte, Montana.

Magnusson, Leifur. Housing by Employers in the United States. U.S. Bureau of Labor Statistics, Bulletin No. 263 (Miscellaneous Series). Washington, D.C.: Government Printing Office, 1920.

Mining & Scientific Press, 3 March 1917.

Montana Standard, 3 March 1966.

Munyon, May. DuPont--The Story of a Company Town. Puyallup, Wa.: Valley Press, Inc., 1972.

National Register of Historic Places Inventory—Nomination Form

For MMS use early
received
date ensured

Continuation sheet

Sources Consulted

Item number 9

Page 2

- Photographs 5, 19 September 1916, 17 October 1916. Pictorial Collections at Hagley Museum and Library, Wilmington, De.
- Ramsay Townsite Plat. Butte-Silver Bow Clerk & Recorder's Office, Courthouse, Butte, Mt.
- Toole, K. Ross. <u>Twentieth-Century Montana</u>; A State of Extremes. Norman: University of Oklahoma Press, 1972.
- Van Gelder, Arthur Pine & Schlatter, Hugo. <u>History of the Explosives Industry in America</u>. New York: Columbia University Press, 1927.
- Wedin, Jim. "Ramsay." Xerox copy in author's possession, N.D.
- Wright, Gwendolyn. <u>Building the Dream: A Social History of Housing in America</u>. New York: Pantheon Books, 1981.

National Register of Historic Places Inventory—Nomination Form

For MPG use only
received
date entered

Continuation sheet verbal Boundary Desc.

Item number 10

Page

From a cement monument marking the S.E. corner of S.W.\\ of S.W.\\ sec. 14 and N.E. corner of N.W.\\ of N.W.\\ sec. 23 T3NR9W thence S. $67^{\circ}42'$ E. 245.52 ft to a point of beginning thence N61°51'E. 423.1 ft, thence S0°03'E. 108.3 ft, thence N89°57'E. 148.0 ft, thence N0°03'W. 295.0 ft, thence S89°57'W. 148.0 ft, thence N0°25'W. 658.8 ft, thence N89°45'E, 371.0 ft, thence N89°47'E. 377.5 ft, thence S0°01'W. 965.67 ft, thence S0°05'E. 377.0 ft, thence S89°55'W. 374.0 ft, thence N89°33'W. 55.9 ft, thence S89°48'W. 166.0 ft, thence N0°12'W. 337.6 ft, thence S89°48'W. 50.0 ft, thence S60°27'W 237.0 ft, thence N29°33'W. 81.0 ft, thence N32°47'E. 138.8 ft, thence N60°27'E. 114.0 ft, thence N29°33'W. 394 ft. to the point of beginning and including the school lot said tract being in Sections 14 and 23, 13NR9W to be known and designated Ramsay Townsite, Silver Bow County, Montana.

National Register of Historic Places Inventory—Nomination Form

For NIFE use gray
received
date unlared

Continuation sheet Multiple Ownership

Item number 4

Page 1

LIST OF PROPERTY OWNERS IN THE RAMSAY HISTORIC DISTRICT

Charles and Denise Hazlett, 1 Laird, Ramsay, Mt. William Hazlett, Jr., 3 Laird, Ramsay, Mt. 59748 Robert and Nancy Hanson, 5 Laird, Ramsay, Mt. 59748 R. David Williams, 7 Laird, Ramsay, Mt. 59748 William W. and Gloria Hazlett, 9 Laird, Ramsay, Mt. 59748 James Cochrane, 11 Laird, Ramsay, Mt. Sam J. Keith, 13 Laird, Ramsay, Mt. 59748 Mrs. Agnes Chamberlin Witt, 15 Laird, Ramsay, Mt. 59748 Homer Earhart, 17 Laird, Ramsay, Mt. 59748 Joseph and Jean Seymour, 19 Laird, Ramsay, Mt. 59748 Park E. and Dorothy J. Conley, 21 Laird, Ramsay, Mt. 59748 Katy R. and Alma E. Hammond, 23 Laird, Ramsay, Mt. 59748 William Mullins, 2 Laird, Ramsay, Mt. 59748 Henry Kruzich and Kathleen M. Cassidy, 4 Laird, Ramsay, Mt. Wallace and Harla Jean Fitz, 6 Laird, Ramsay, Mt. Maynard Hanson, 8 Laird, Ramsay, Mt. 59748 James L. and Audrey N. Cramer, 10 Laird, Ramsay, Mt. 59748 James and Donna Stevison, 12 Laird, Ramsay, Mt. 59748 Jack Piipo, c/o Maynard & Margaret Hanson, 14 Laird, Ramsay, Mt. 59748 Dimitri and Josephine Nowikow, 16 Laird, Ramsay, Mt. 59748 Dan P. and Karen L. Kraft, 18 Laird, Ramsay, Mt. 59748 Sidney Atkins, c/o Renne and Rhonda Earhart, 20 Laird, Ramsay, Mt. 59748 William and Elva Hawke, 22 Laird, Ramsay, Mt. 59748 Henry L. and Loretta Tierney, 26 Laird, Ramsay, Mt. Irene McLaughlin, 28 Palmer, Ramsay, Mt. 59748 Eugene and Rae Clark, 27 Palmer, Ramsay, Mt. 59748 Paul and Laurel Ripley, 29 Palmer, Ramsay, Mt. 59748 George Gluck, 30 Palmer, Ramsay, Mt. 59748 Gerald and Carol Pushard, 31 Palmer, Ramsay, Mt. 59748 Marie Mee, 32 Palmer, Ramsay, Mt. 59748 Lazlo Tetmajer, P. O. Box 546, Butte, Mt. 59701 Patricia A. Gilbert, c/o Howard Brunji, 34 Palmer, Ramsay, Mt. James and Shirley Wedin, 35 Palmer, Ramsay, Mt.

Homer Earhart, 17 Laird, Ramsay--Garages facing south on Russell Maynard and Margaret Hanson, 8 Laird, Ramsay--Garages behind Laird St. Sam J. Keith, 13 Laird, Ramsay--Garages facing north on Russell St. Jerry Earhart, Ramsay, Mt.--3 stone magazines in Ramsay, new house behind school








2 Laird St.--DuPont-Style Cottage Ramsay Historic District Photographer: Mark Fiege Date: March 1986 Negs at SHPO, Helena, MT View to northwest Photo No.: 1

32 Palmer St.--DuPont-Style Cottage Ramsay Historic District Photographer: Mark Fiege Date: March 1986 Negs at SHPO, Helena, MT View to northwest Photo No.: 2

22 Laird St.--Hopewell-style cottage Ramsay Historic District Photographer: Mark Fiege Date: March 1986 Negs at SHPO, Helena, MT View to northwest Photo No.: 3





18 Laird St.--Hopewell-style cottage Ramsay Historic District Photographer: Mark Fiege Date: March 1986 Negs at SHPO, Helena, MT View to southwest Photo No.: 4

7 Laird St.--Louviers-style cottage Ramsay Historic District Photographer: Mark Fiege Date: March 1986 Negs at SHPO, Helena, MT View to east Photo No.: 5

21 Laird St.--Superintendents' House Ramsay Historic District Photographer: Mark Fiege Date: March 1986 Negs at SHPO, Helena, MT View to northeast Photo No.: 6







23 Laird St.--Ass't Manager's House Ramsay Historic District Photographer: Mark Fiege Date: March 1986 Negs at SHPO, Helena, MT View to east Photo No.: 7

> 26 Laird St.--DuPont Officials House Ramsay Historic District Photographer: Mark Fiege Date: March 1986 Negs at SHPO, Helena, MT View to west Photo No.: 8

Streetscape--south Laird St. and DuPont Co. executive's houses Ramsay Historic District Photographer: Mark Fiege Date: March 1986
Negs at SHPO, Helena, MT View to northeast Photo No: 9







Old dynamite magazine in Ramsay Ramsay Historic District Photographer: Mark Fiege Date: March 1986 Negs at SHPO, Helena, MT View to north Photo No.: 10

His toric garages on north side of
Russell St.
Ramsay historic District
Photographer: Mark Fiege
Date: March 1986
Negs at SHPO, Helena, MT
View to northeast
Photo No.: 11

13 Laird St.--former DuPont-style cottage which has lost historic integrity-mon-contributing Ramsay Historic District Photographer: Mark Fiege Date: March 1986
Negs at SHPO, Helena, MT View to southeast Photo No.: 12













17 Laird St.--former DuPont-style cottage which has lost historic integrity--non-contributing Ramsay Historic District Photographer: Mark Fiege Date: March 1986
Negs at SHPO, Helena, MT View to southeast Photo No.: 13

Ramsay School--due to extensive alteration, has lost hist. integrity Ramsay Historic District Photographer: Mark Fiege Date: March 1986 Negs at SHPO, Helena, MT Pnoto No.: 14

Streetscape--east side of Laird St. with Louviers-style cottages
Ramsay Historic District
Photographer: Mark Fiege
Date: March 1986
Negs at SHPO, Helena, MT
Photo No.: 15
View to north







Streetscape--west side of Palmer St. with DuPont-style cottages
Ramsay Historic District
Photographer: Mark Fiege
Date: March 1986
Negs at SHPO, Helena, MT
View to south
Photo No.: 16

Alley between Laird and Palmer Strs.
Ramsay Historic District
Photographer: Mark Fiege
Date: March 1986
Negs at SHPO, Helena, MT
View to north
Photo No.: 17


Park and skating rink between 22 and 26 Laird Street
Ramsay Historic District
Photographer: Mark Fiege
Date: March 1986
Negs at SHPO, Helena, MT
View to west
Photo No.: 18













Historic photo of 21 Laird St--the Superintendent's House Ramsay Historic District Photographer: unknown Date: Circa 1930s Negs at SHPO, Helena, MT View to northeast Photo No.: 19

photo courtesy of Bill Mullins

Historic Photo--Ramsay Boys Drum
Corp with 23 Laird in background
Ramsay Historic District
Photographer: unknown
Date: 1932
Negs at SHPO, Helena, MT
View to east
Photo No.: 20

photo courtesy of Bill Mullins

Historic photo--2 Laird St. Ramsay Historic District Photographer: unknown Date: Circa 1930s or 1940s Negs at SHPO, Helena, MT View to northwest Photo No.: 21

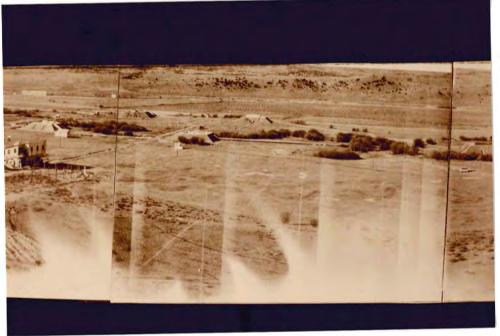
photo courtesy of Bill Mullins


















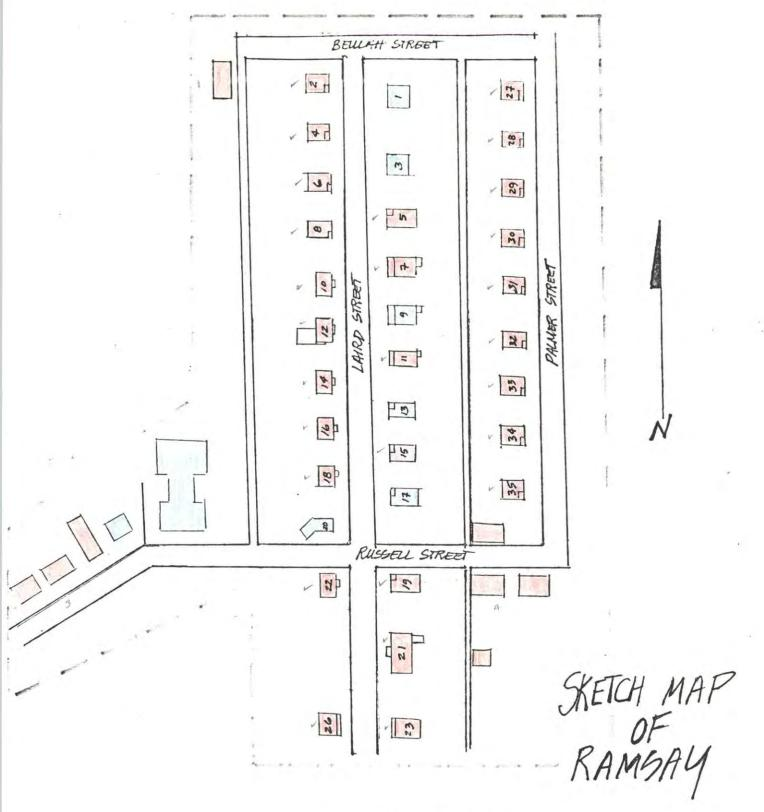








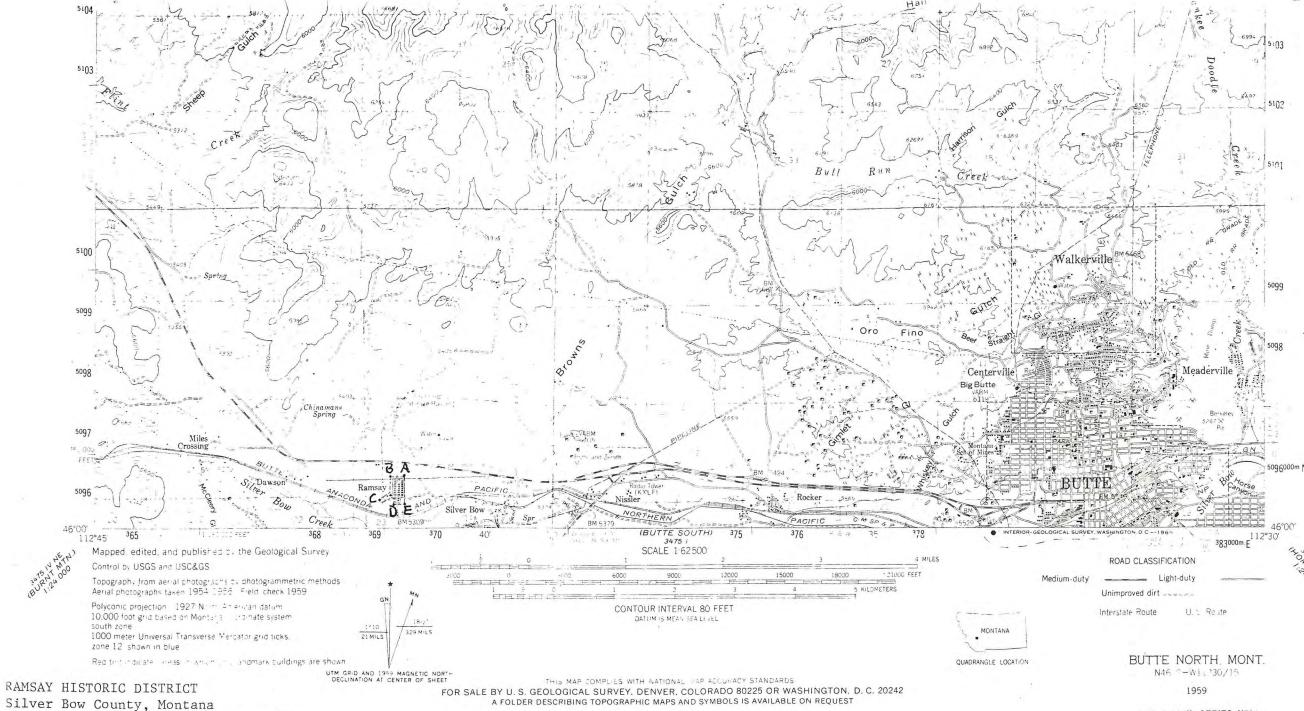




Pink: Contributing buildings Blue: Non-contributing buildings

Historic district boundary

NOT TO SCALE



RAMSAY HISTORIC DISTRICT

sect.14 and NE4NW4 sect. 23, T3N; R9W

TM References: all sone 12

1-711-670

50/5096050 B: 369400/5096050 50/5095700 D: 369450/5095600

AMS 3476 II-SERIES V794